# What's happening in Dunoon?

Ann Campbell Dunoon Area Alliance





Image: Dunoon Burgh Hall







Image: Metal sign, Castle Gardens





## 'Vulnerable' Scottish rural towns listed

© 28 May 2012





The report suggested Campbeltown, along with Dunoon, were most vulnerable to downturn

Campbeltown and Dunoon in Argyll and Bute are the most vulnerable rural places in Scotland to a downturn, according to a new report.

# Dunoon + Cowal Co-Works meetups

creating a home for freelancers, home-based workers & entrepreneurs at any stage of business



DUNOON AREA ALLJANCE

# Grow Food, Grow Dunoon



### Dunoon Forward App









DUNOON AREA ALLJANCE





Image: Dunoon Gardens


## **Dunoon Forward?**

Hannah Clinch


Socially engaged designer and social enterprise learning facilitator

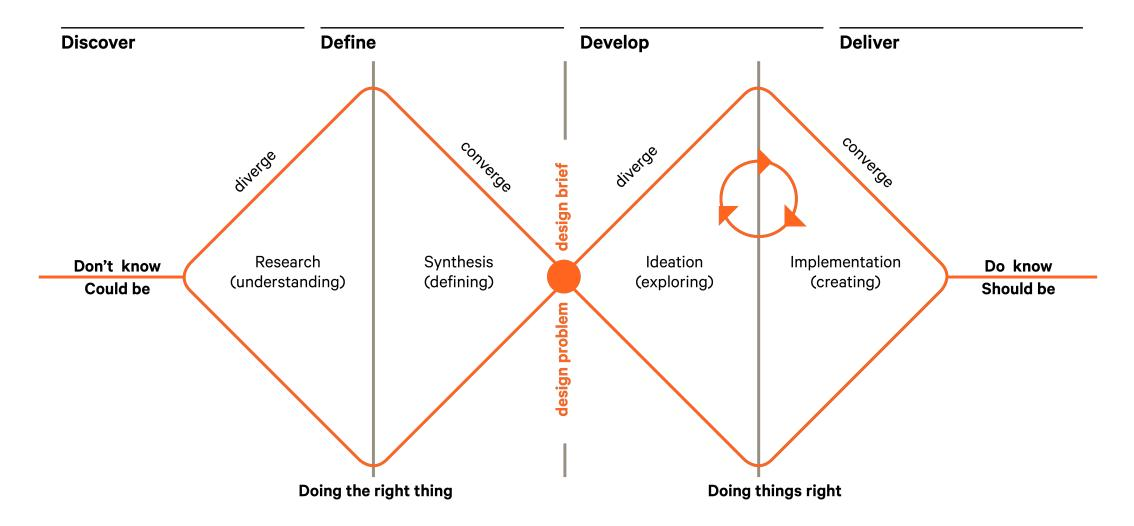
Tacit-Tacit & POP Shop Enterprises CIC












Based on the 'Double Diamond' by the Design Council (UK) <a href="https://www.designcouncil.org.uk/news-opinion/design-process-what-double-diamond">https://www.designcouncil.org.uk/news-opinion/design-process-what-double-diamond</a>



# Dunoon + Cowal Co-Works meetups

creating a home for freelancers, home-based workers & entrepreneurs at any stage of business



dates: Sep 27, Oct 25, Nov 29

meetups are informal gatherings open to people developing enterprising ideas locally. Free + kid friendly

lunch can be purchased from the Queen's Hall Cafe

more info: hannah@tacit-tacit.co.uk

dunoonandcowalcoworks.org.uk

f@dunoonandcowalcoworks

#positivegrowth

# People Of Place

# Shop

- Sustainable design
- Heritage
- **Built Environment**





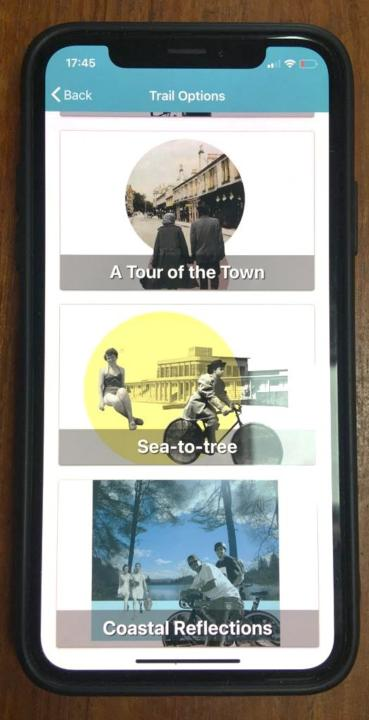


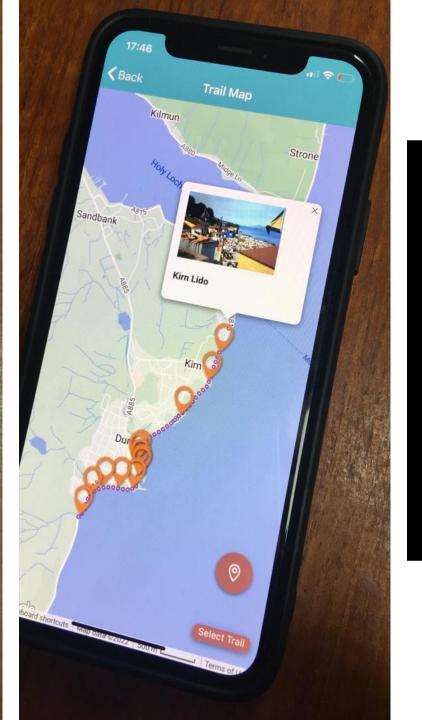




**Dunoon Pier**, 1900

**Dunoon Pier**, 2022







Your on-the-move heritage guide to the Dunoon area

Featuring 50+ historic sites, 5 trails and a host of family friendly activities to help you explore the area on foot and by bike

#### Download and discover

Use your phone to read the QR code (right) and link directly to your App provider

#### Locally made

Content for Dunoon Forward has been created by tacit-tacit.co.uk and local contributors















**Education** 

Visitor experience

**Community health** 

# Maximisation



we are building a beach hut











### Supported by:











BE-ST













#### Community workshops, walks & talks




























## **Creative Adaption**

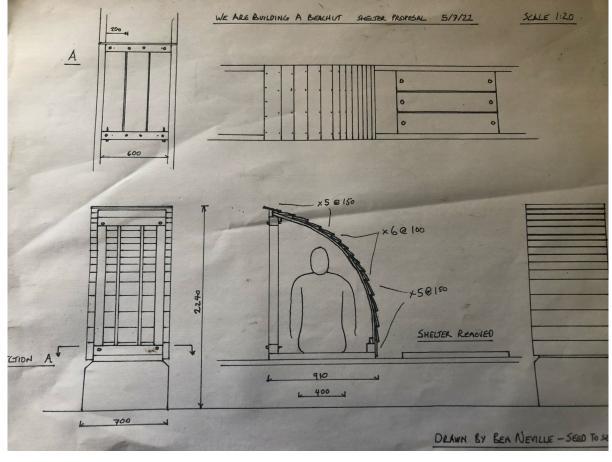


**Woven Hazel panels** 



**Hooks for lampposts** 





Creating shelter that adapts to the existing infrastructure of West Bay.



Fixing a broken guttering to support education about water management.

## Beach greenery, West Bay



Marram Grass (left) and May Weed (right) are two plants that grow on the shingle at West Bay, providing a vital habitat to wildlife.

©Illustrations by Katie Edge Mellor











Protected Habitat **Green Map icons** 

Make it good for the community and the visitors will come anyway.







## pessimism of the intellect, optimism in the work

Antonio Gramsci (with a tweak)